

# MAINTENANCE ASSET MANAGEMENT SYSTEMS OF TURKEY



TEM/HEEP Area V 2014 ANNUAL MEETING





### GENERAL OVERVIEW of HIGHWAY NETWORK

**ROAD INFRASTRUCTURE INVESTMENTS** 

### ASSET MANAGEMENT SYSTEMS & IT

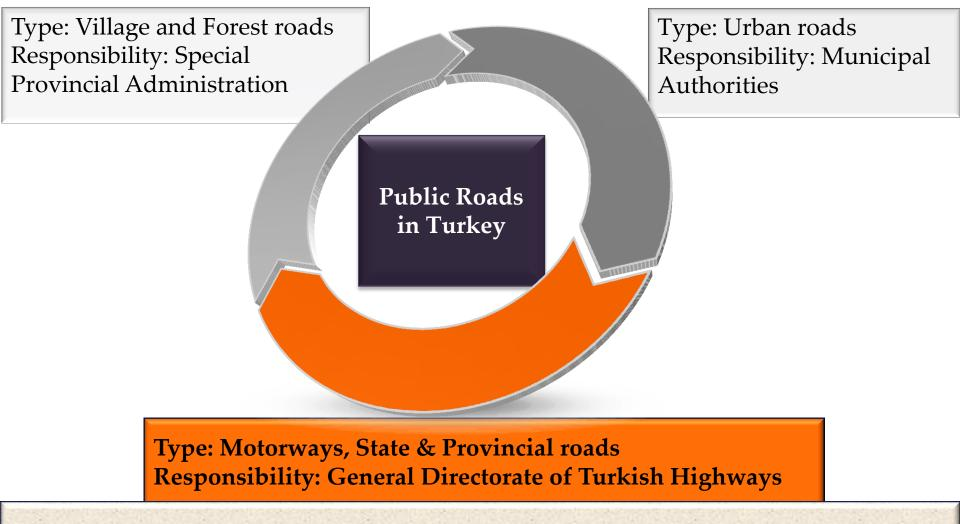
Tem/Heep Area V 2014 Annual Meeting

1

3

2



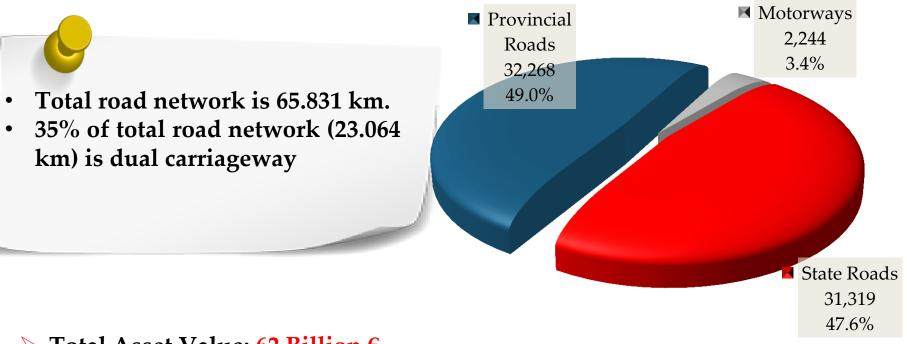


The road network excluding urban roads is about 385.000 km in length



### NATIONAL HIGHWAY NETWORK

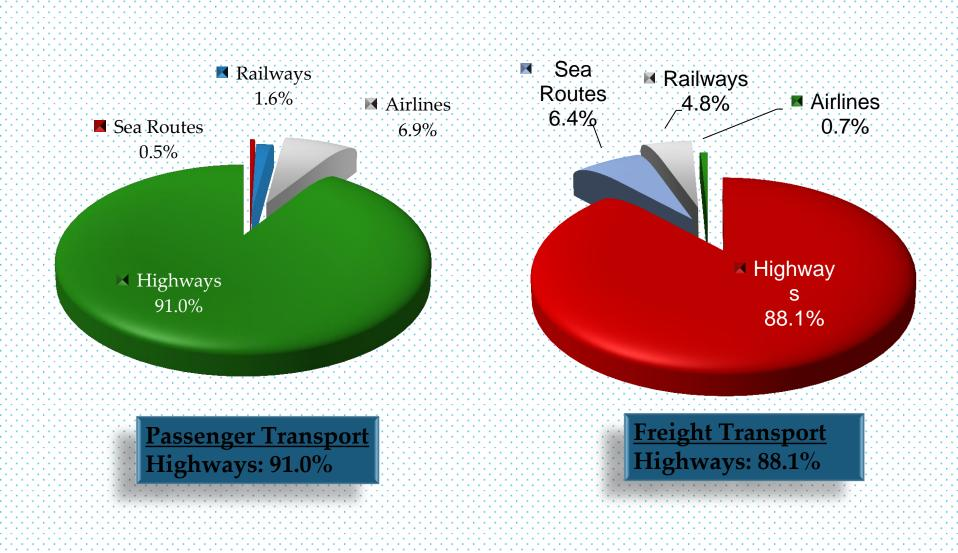
## Road Network (Km)



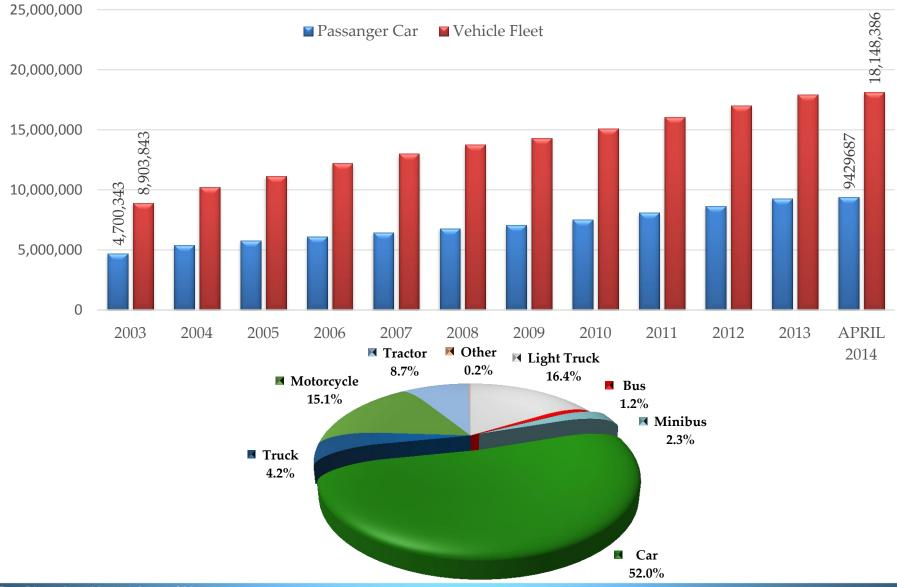
- ➤ Total Asset Value: 62 Billion €
- Road Density: 50 km / 100 km<sup>2</sup> (Excl.Urban Roads)
- Motorway Density: 2.85/ 1000 km<sup>2</sup>

KGM Maintenance Asset Management Systems Of Turkey

### PASSENGER & FREIGHT TRANSPORT



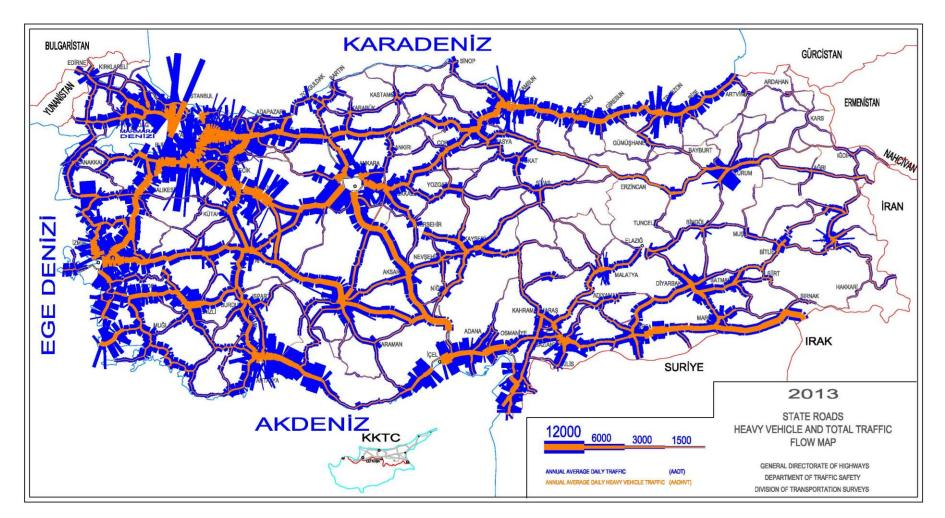


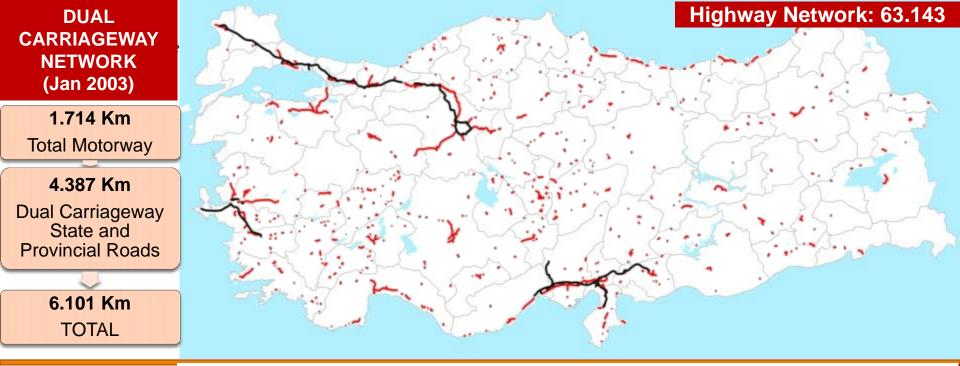




### **TRAFFIC VOLUME MAP 2013**

➢ In our highway network, the rate of heavy vehicle traffic volume is 26%





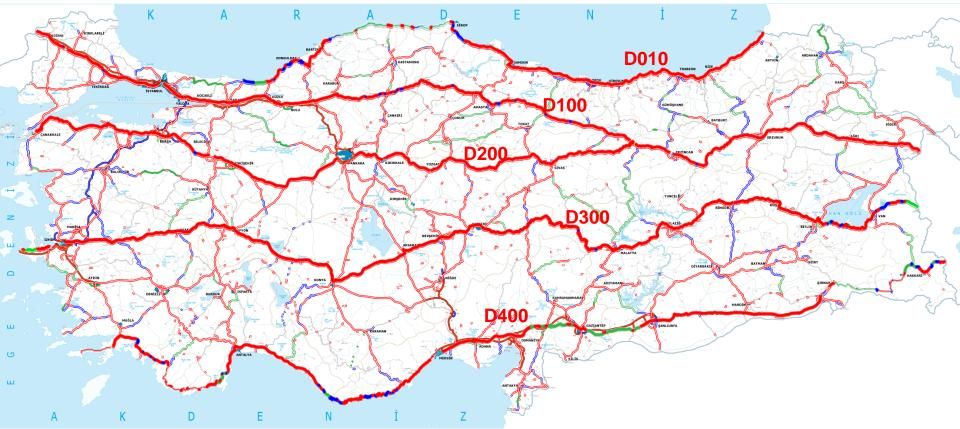




Maintenance Asset Management Systems Of Turkey

### **DEVELOPMENT OF WEST-EAST AXES**

D010 : Karasu-Zonguldak-Sinop-Samsun-Ordu-Giresun-Trabzon-Rize-Sarp Border Gate D100 : Kapıkule Border Gate-Edirne-İstanbul–Gerede-Amasya-Erzincan–Erzurum-Gürbulak B.G



D200 : Çanakkale-Bursa-Eskişehir-Ankara-Kırıkkale-Yozgat-Yıldızeli-Refahiye D300 : Çeşme-İzmir-Afyon-Nevşehir–Kayseri-Malatya-Elazığ-Muş-Bitlis-Van-Kapıköy B.G. D400: Datça-Fethiye-Antalya-Mersin-Adana-Şanlıurfa-Cizre-Yüksekova-Esendere B.G Maintenance Asset Management Systems Of Turkey

### **DEVELOPMENT OF NORTH-SOUTH AXES**



	DUAL CARRIAGEWAY	SINGLE CARRIAGEWAY	TOTAL
IN OPERATION	8.678	511	9.189
UNDER CONSTRUCTION	1.204	222	1.426
WILL BE TENDERED	856	283	1.139
TOTAL	10.738	1.016	11.754



### ASSET MANAGEMENT SYSTEMS & IT

DEVELOPMENT OF GIS BASED HIGHWAY INFORMATION SYSTEM

**ROAD INVENTORY DATA UPDATE** 

GIS BASED ROAD MAINTENANCE MANAGEMENT SYSTEM

**ROUTE ANALYSES & ROAD MAINTENANCE** 

**ROUTE ANALYSES & EXCESS LOAD VEHICLE PERMISSION** 

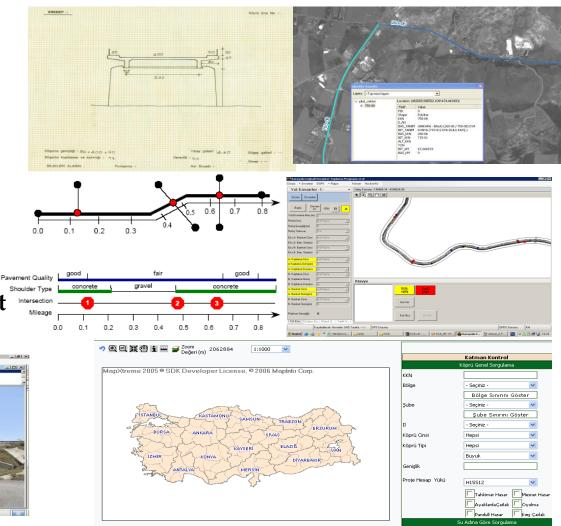
BITUMEN STORAGE SYSTEM

PAVEMENT MANAGEMENT SYSTEM



### DEVELOPMENT OF GIS BASED HIGHWAY INFORMATION SYSTEM

- Existing Data Conversion
- Base Map Development
- Development of Roadway
- **Inventory Systems**
- Database Design
- Data Acquisition
- Web Application Development<sup>®</sup>







Maintenance Asset Management Systems Of Turkey

### **ROAD INVENTORY DATA UPDATE**

• Updating Regional Road Inventory Data



Field trip



**GNSS Receiver** 

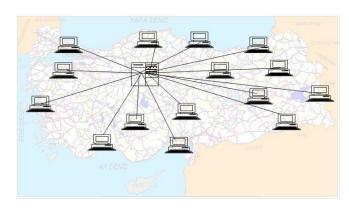


DGPS receiver & antenna

# GNSS data acqusition unit



• Data Transfer and Updating Database.







#### Laser meter





### GIS BASED ROAD MAINTENANCE MANAGEMENT SYSTEM

#### http://yol.kgm.gov.tr/kbys/uygulama.aspx





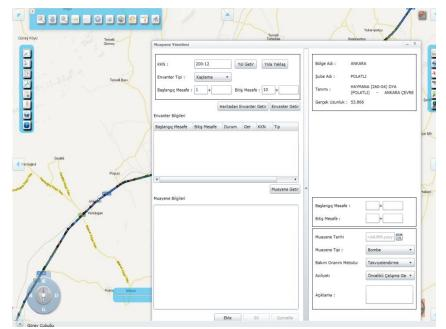
### GIS BASED ROAD MAINTENANCE MANAGEMENT SYSTEM

### **Updating & querying & reporting**

- > Road Inventories,
- > Road Structures,
- Maintenance History
- Maintenance Management Program from web.



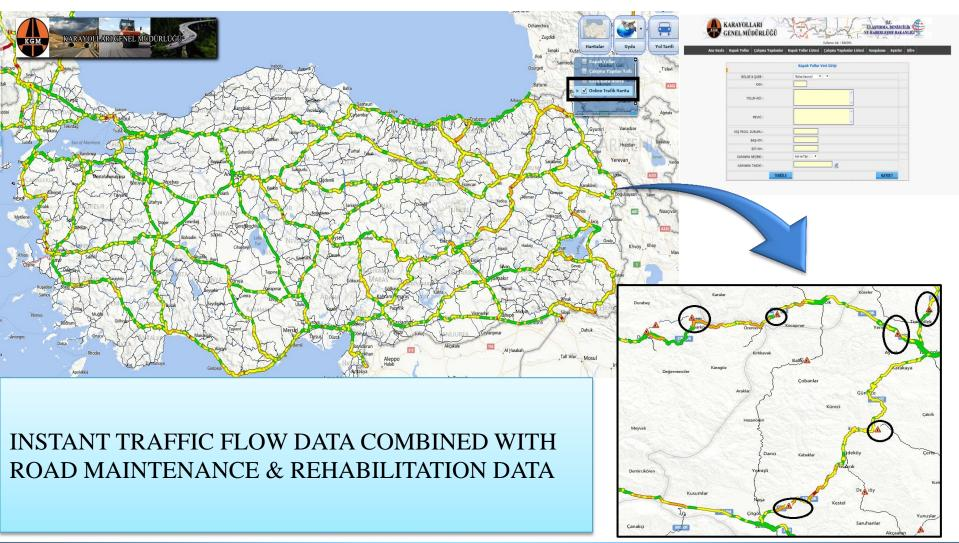








### **ROUTE ANALYSES & ROAD MAINTENANCE**



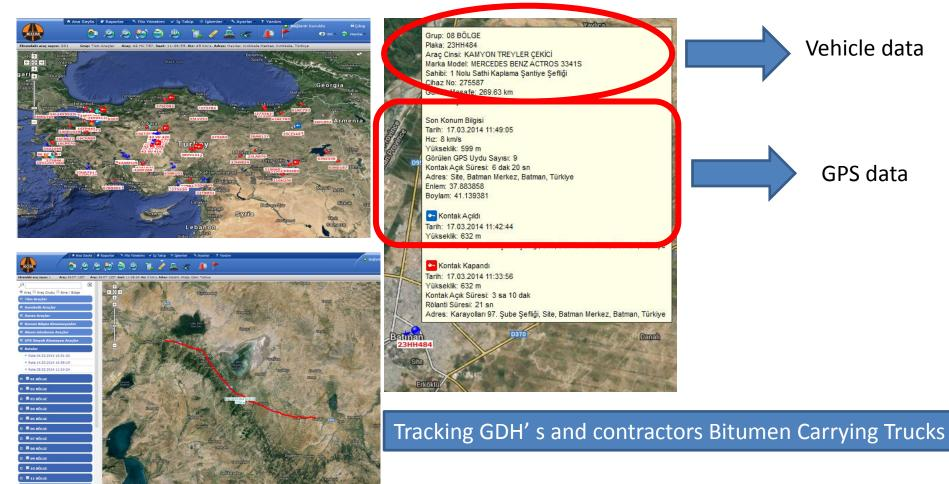


### **ROUTE ANALYSES & EXCESS LOAD VEHICLE PERMISSION**

	Ödeme Bilgileri
- Taşımayı Yapan	
🐵 Yeti Firma/Şahıs. 🔿 Yabancı Firma	Vergi Dairesi 003107-SINANIPAŞA 👻 Seri Sıra Ne 112233
Vergi Na/T.C. No	Banka T.VAK/FLAR BANKASI TA O. • Odeme Tarihi 25.03.2014
- Araçlar-	T.C Kimilik No 12345678900 Vergi No 3321313212
G EGM Tarafından Tescill O Diğer Araçlar	
Piaka	
Tescil Belgesi No	Yol üzeri noktalara tıklayarak ya da listeden ilçe seçerek güzergahınızı belirleyin. ESKİŞEHİR 🔹 MERKEZ 🔹 Bue
- Taşımaya Ait Bilgiler-	Güzergahı noktalarla belirledikten sonra güzergah çizdirme yapın. Güzergah Çiz Temiste
Belge Sünesi 💩 Bir Taşıma İçin 🕥 Süreli	Georgia) EskişEHiR Tepebaş
Beige Süresi 🤐 Bir Taşıma için 🖱 Süresi Başlangıç Tarihi 27.03.2014 🏧 Bitiş Tarihi 👘	+ Constant
	- Change Lings And Lings A
Taşımaya Ait Özel Bilgiler	
	A Provide the second second second second second second second second second second second second second second
Yüke Ait Bügiler	A Black of Strand Charles A Constant of Start
Yükün Cinsi/Markası/Tipi	CALLER AT ACTURINE CALLER SALES
Yüke Alt Özel Bilgiler	wenter and DIAAAAAAAAAAAAAAAAAAAAAAAAAAAAAAAAAAAA
Genişlik(m)         Yükseklik(m)         Uzunluk(m)         Ağırlığı(kg)           0-9         0-9         1-80         >100	LAP TOTAL TOTAL DEPTRON DAMES THE ROAD
Aracın Yüklü Durumdaki Bilgileri	A CONTRACT OF THE CONTRACT.
A STATE AND A STAT	BLACK WAR IN A A WITH A WAR AND A WA
Genişlik(m)         Yükseklik(m)         Uzunluk(m)         Ağırlığı(kg)         Safra(kg)         Ekipman(kg)           0-9         0-9         1-80         >100         >100         >100         >100	A Andrew A Contraction of Statistics
0-9 1-80 >100 Toplam Dingil Sayisi Toplam Bog Ağırlık	o relived any Market Alanoo Mooul
	Podos
	ration (allow Derrez Zur )
-Bilgilendirme Servisleri	Name Hamah / & I St dd /
Kısa Mesaj İstiyorum 🥃 Elektronik Posta İstiyorum 🕞	Kaydet
Ödeme Türü 👜 Vergi Daihesi 🛞 Banka 💮 Harçtan Muaf	
- Ödeme Bilgileri	I have the second
Vergi Dairesi Sepiniz.    Alindi No	2 Var Stand
Odeme Tarihi Vergi No Vergi Kimilik No T.C Kimilik No To Kimilik No	
Yol üzeri noktalara tiklayarak ya da listeden liçe seçerek güzergahınızı belirleyin. ADANA 🔫 ALADAĞ 🔫 🛙 Ekis	
Güzergahı noktalarla belirledikten sonra güzergah çizdirme yapın. Güzergah Çiz Temizle	
Güzərgahı naktalarla bəlirlədiklən sonra güzərgah çizdirmə yaşın. Güzərgah Çir Temizin Usğulforogygenin (Georgia)	
	and the second
Logonomic Constanting Constant	E s
	E s
Antonio Carlos C	E E
Language	5
Antonio Carlos C	E S
Antonio Carlos C	E E
Antonio Carlos C	E E
Antonio Carlos C	Are sårlig körli veri obsisker

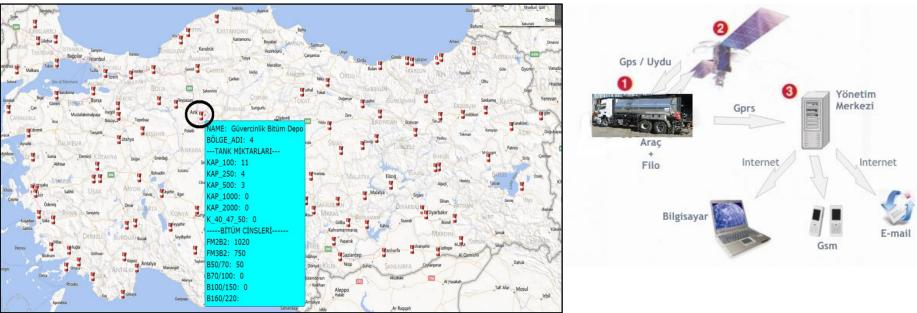


### **VEHICLE TRACKING & MANAGEMENT SYSTEM**





### **BITUMEN STORAGE SYSTEM**





• Online and up to date data like Storage capacity, Unused capacity, Bitumen types, annual usage and stock of Bitumen etc... Can be easily accessed.



### PAVEMENT MANAGEMENT SYSTEM

