

OUTLINE

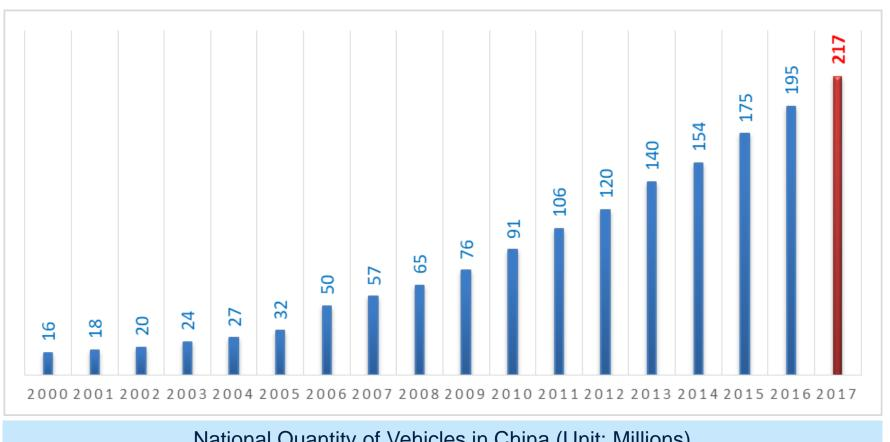


Challenges of Road Traffic Development of ICV Development of Smart Highway 3 **What Next Steps**

1. Challenges of Road Traffic



• By 2017, the national total number of vehicles reached 217 millions, which is 13.5 times of those in 2000, with an average annual growth rate of 14.3%.





National Quantity of Vehicles in China (Unit: Millions)

1. Challenges of Road Traffic



Congestion



Accidents & casualties



Air pollution



Parking

Aged person mobility

Search parking

Bad experience

Congestion

Fatigue & distraction

Accidents

emission & pollution

Safety

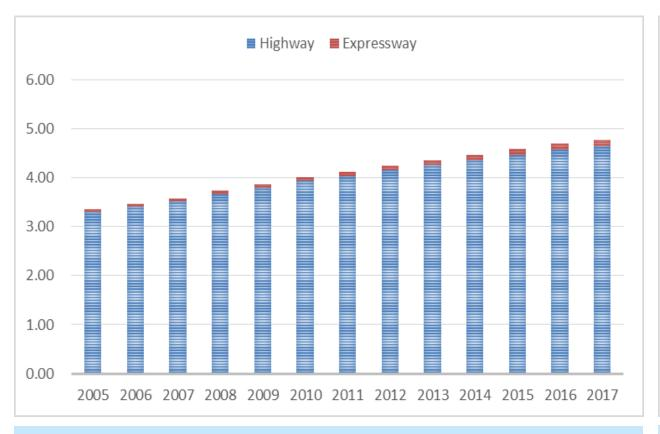
Car Sharing

Natural disasters

1. Challenges of Road Traffic



• By 2017, the total mileage of the highway is 4.77 million km, including 136.5 thousand km expressway, connecting 98% cities whose population is more than 200 thousands.



Mileage of the highway (Unit: Millions KM)

Mileage of the Expressway (Unit: Thousands KM)

2. Development of ICV



Pilot Zones of Connected Vehicle and ITS Based on Broadband Mobile Internet.

Technology Research

- Intelligent electric vehicle
- Chip in vehicle
- Smart computing platform
- Automotive cyber security
- Vehicle infrastructure Integration (VII)
- •

Closed Test Fields



Opening Test Roads



Test and Certificate

Standards

National ICV (Beijing) Pilot Zone



Phase 1: Jan. 2016- Dec. 2017

Closed Fields &Certification Center

Phase 2: Dec.2017-Jan.2019

Opening Roads

Phase 3: Jan.2019-Dec.2020
Whole City







Vehicle number:	300 (270 for backdrop)	1000 (900 for backdrop)	10000 (9000 for backdrop)
Road mileage:	42 km	217 km	800 km
Road type:	Urban + Rural	Highway + Urban + Rural	Highway + Urban + Rural
Application scenarios:	50	180	300

National ICV (Beijing) Pilot Zone





- Opening Roads:
 123 km on 44 roads
- Companies with Test





DAIMLER







Tencent 腾讯





 Test mileages in Beijing: over 52803 km

National ICV (Shanghai) Pilot Zone



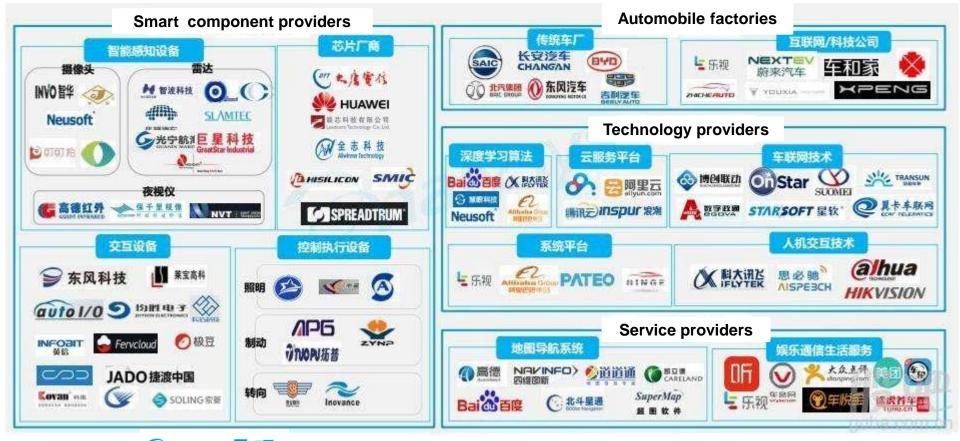


scenarios:

Draft Development Strategy of Intelligent Vehicles



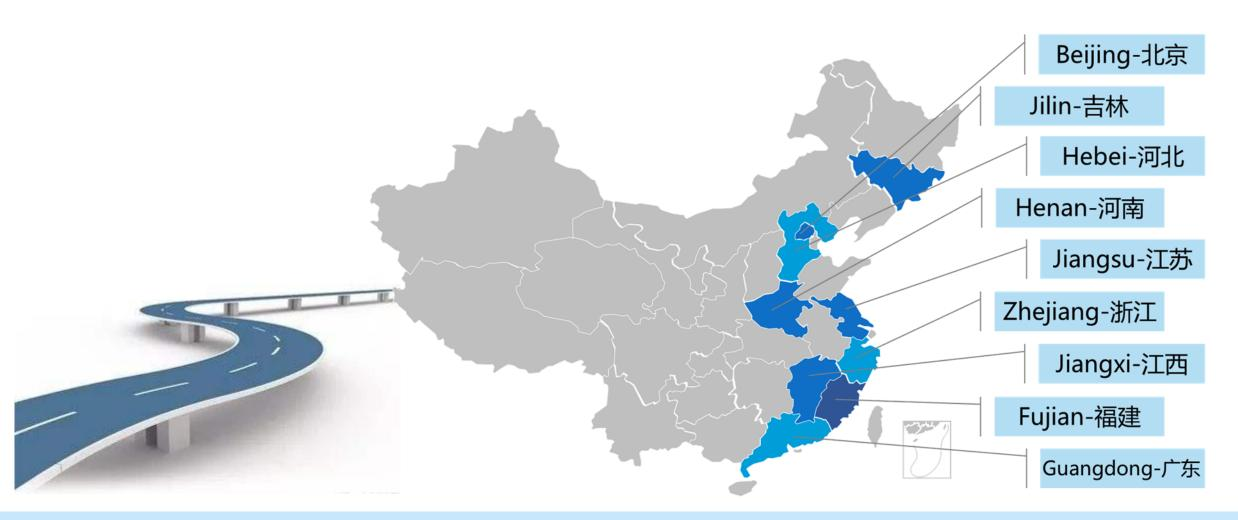
 The National Development and Reform Commission (NDRC) issued a draft Strategy for the Innovation and Development of Intelligent Vehicles in Jan. 2018.



3. Development of Smart Highway



Pilot Project: New Generation Traffic Control System and Smart Highway.



3. Development of Smart Highway



Pilot Project: New Generation Traffic Control System and Smart Highway.



3.1 Digital and Connected Infrastructure

Cloud computing

Connected

Infrastructure

Intelligent energy

Modular pavement

Pavement status



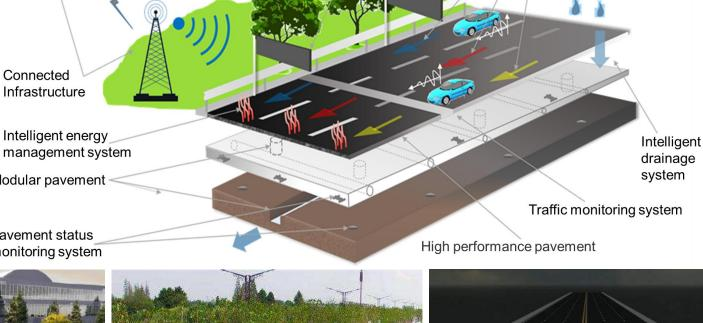
Intelligent road markings

- High-precision map
- Digital management of infrastructure and markings
- Communication:
 - DSRC/ WIFI/ LTE-V/ 5G
- Traffic, environment and infrastructure monitoring









Intelligent roadside service facilities

3.2. Vehicle Infrastructure Integration



Obstacle detection

Curve negotiation

Signal coordination

 Drive Blind Area Forewarning Congestion information

Accident information

Construction information

Weather alert

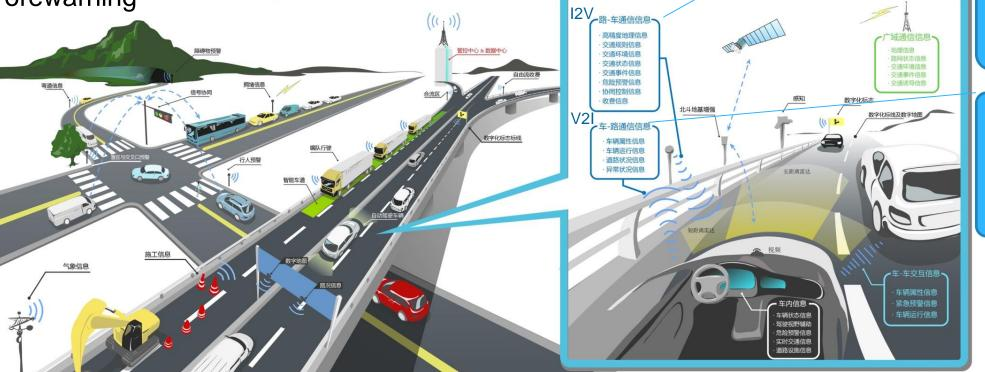
I2V information

- High-precision map
- Traffic regulations
- Traffic congestion
- Accidents
- Obstacle forewarning
- Signal coordination
- Toll information

•

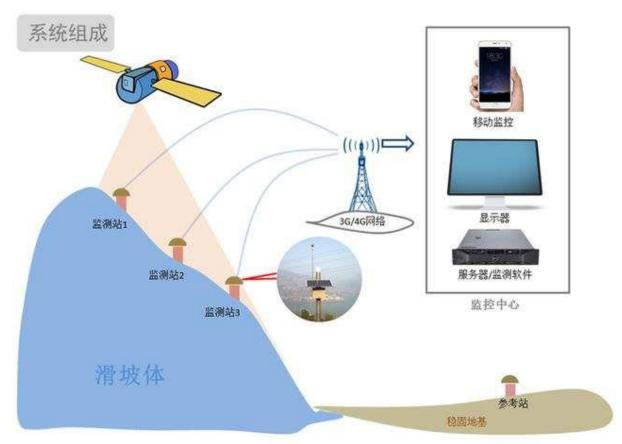
V2I information

- Vehicle information
- Vehicle operation
- Abnormal status
-



3.3 Application of Beidou navigation





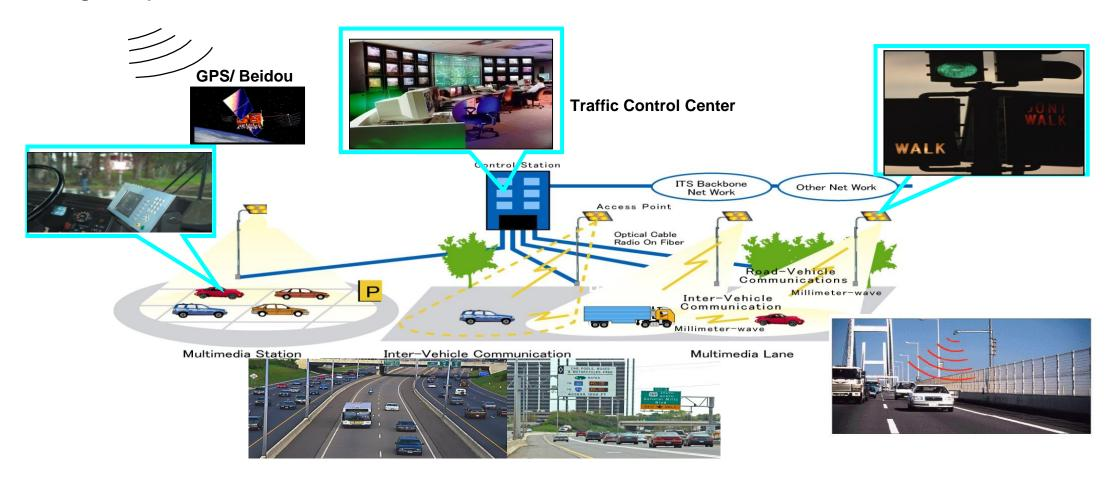


Monitoring the status of Infrastructure

No Parking Electronic Toll Collection

3.4 Highway Operation Based on Big data

- Highway operation, management, maintenance
- **Emergency command**



3.5 Mobile Information service





天安门 1小时25分 **三路线详情**

Search Places Near

Your Road Trip

直门医院 🕻

Search and Order Car Charging Point



Alipay & Wechat to pay for Highway Toll, Parking, Subway or Bus tickets

4. What Next Steps



- The Cooperative development of Smart Cities, Intelligent Transport System and ICV will building a new mobility system in the future.
- Promote the Digital and connected Infrastructure:
 - Establishing high-precision 3D traffic geographic information system (GIS-T),
 - Establishing a digital management system of highway route, pavement, markings, facilities and surrounding environment,
 - Monitoring, analysis, prediction, maintenance of the life-cycle performance of infrastructure, and
 - Collection and application of mobile location data and social media data for analyzing and predicting the transportation operation status.

4. What Next Steps



- Construction of new generation communication facilities along Highway, including 5G Base Stations and BeiDou Ground-Based Enhancing System.
- Research on standards for connected infrastructure, high-precision map, V2I communication, cloud computing platforms, information safety and so on.



