


UNITED NATIONS ECONOMIC COMMISSION FOR EUROPE

7th session of the Expert Group on Euro-Asian Transport Linkages



Developing Euro-Asian Inland Transport Links

Progress
October 2011

Michalis Adamantiadis
Chief, Transport and Infrastructure Development Section



Background EATL Phase I

- Part of UN global interregional transport links project
- UNDA Capacity Building
- Implemented jointly by ECE and ESCAP 2003-2007
- Objectives:
 - To identify Euro-Asian inland transport links
 - To strengthen the capacities of national officials
 - Put in operation Euro-Asian transport links
- Participants: 18 countries along on the Euro-Asian land bridge



EATL Phase I- Main Achievements

- Selection of main Euro-Asian road, rail and inland water transport routes, transshipment points & ports
- Prioritization of projects on agreed methodology
- First analysis of physical and non-physical obstacles
- Establishment of database and GIS maps
- Organization of 6 EGM and many capacity building national, regional and interregional workshops
- Joint ECE-ESCAP study with results, conclusions and recommendations on the way to proceed





UNITED NATIONS ECONOMIC COMMISSION FOR EUROPE

70th Session of the UNECE Inland Transport Committee



Euro-Asian Transport Links Ministerial Meeting

19-21 February 2008 | Geneva, Switzerland





EATL Phase II

- ECE Group of Experts to monitor and coordinate EATL developments
- EATL Phase II (2008-todate) objectives
 - Wider geographical coverage;
 - Continue projects' prioritization and implementation
 - Put emphasis on facilitation aspects;
 - Further develop and update GIS database;
 - Promote harmonized legislation and procedures
 - Strengthen capacities of national officials
 - Improve operational performance, including border crossing, compare inland transport options with maritime
- 27 countries active participation (NFP) and contribution
- Partial funding from Russian Government's co-funding MoT Kazakhstan, Turkey, OSCE, BSEC
- UNECE secretariat and technical backstopping and support





EATL Phase II achievements

Phase II

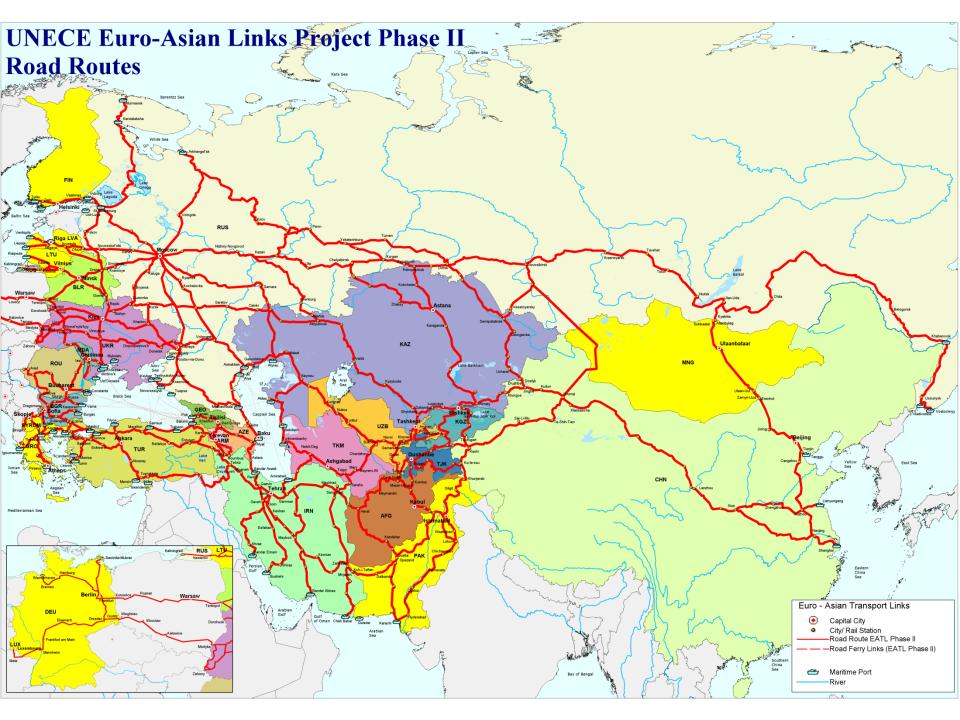
- 1. SWOT Analysis: Useful information on strong and weak points of EATL inland transport links, potential for further development and threats;
- 2. Study transport statistics, flows and trends showed: Rapid growth of Europe- Asian trade, increasing inter Asian trade trends;
- 3. Phase I priority projects reviewed: 54 % completed, 23 % with longer implementation time-frame, now part of EATL Phase II);
- 4. EATL priority routes and EATL ports, transshipment points and terminals: Extended to include the 9 newly involved counties;
- 5. 404 projects proposed total cost US\$ 246 billion.
 - 287 projects along EATL routes with US\$ 189 billion cost and
 - 117 projects of national importance with US\$ 57 billion cost;

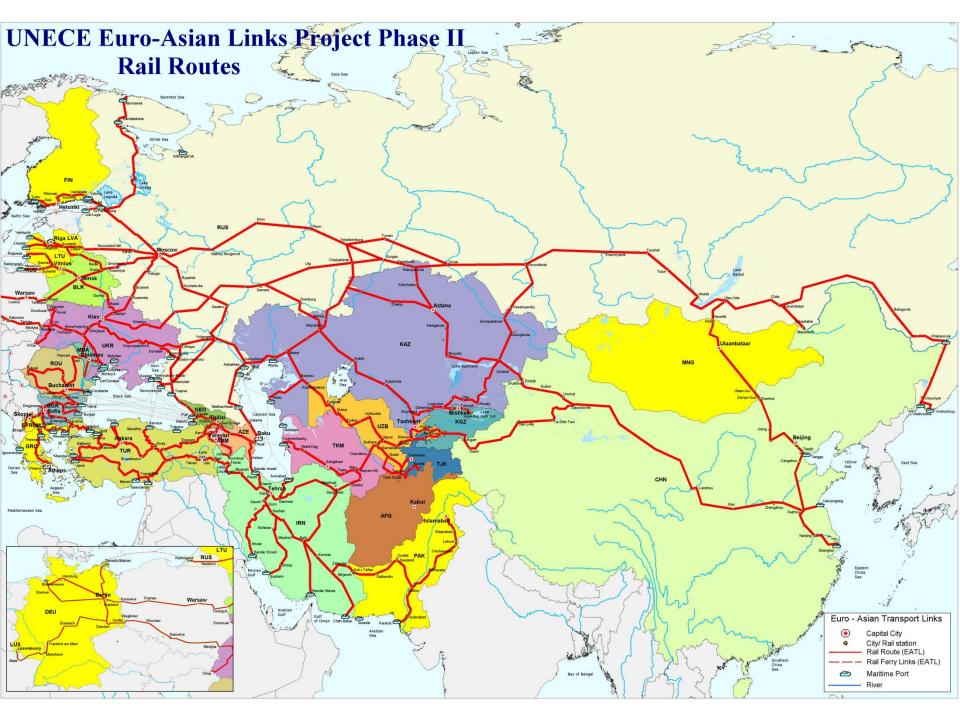


EATL Phase II achievements, (cont'd)

- 6. Comparison study of Euro-Asian maritime routes with selected rail routes: *In five out of the nine scenarios, rail transport performs better than maritime for both the cost and time!*
- 7. Collection and processing of huge volume of GIS data finalized and web based GIS application is ongoing: New GIS maps prepared for the EATL region and each country involved.
- 8. Analytical work on non-physical obstacles to transport along the Euro-Asian Transport routes is ongoing. *One thousand questionnaires have been sent.*Long waiting times at BCP some times a whole day. Few work 24H/7Days.

 Long delays for Veterinary, Phyto-sanitary, passport, transit, visa and other controls







EATL the way ahead

- Continuing new Phase III Coordination and monitoring
- Extension of the EATL Group of Experts for 2 more years
- EATL Meeting of Minister of Transport in 2012
- Partial funding of Phase III from Russian Federation
- Focused workplan to be discussed at 7th EGM aimed at making Euro-Asian inland transport links operational

 - Analyse and compare **existing transport needs** with inland transport solutions Facilitate and simplify **customs procedures** and assist **capacity-building** Support **national transport and trade facilitation** action plans and committees Promote **initiatives and projects (NS)**: RF-IRN-IND and (**EW-North / Central / South)** Transsiberian, TRACECA and CHI-CA-IRN-TUR-W.EUR), case studies and best practices
 - Further improve GIS internet free-access application and develop a web tool for comparison between inland transport options and maritime
- Extend geographic coverage and promote inter-country cooperation for the coordinated development of EATL routes



UNITED NATIONS ECONOMIC COMMISSION FOR EUROPE

