







# 40<sup>th</sup> ICP Modelling and Mapping Task Force Meeting and 31<sup>st</sup> CCE workshop

Oslo, Norway

23<sup>rd</sup> to 25<sup>th</sup> April 2024

# **Practical Information**

The Norwegian Institute for Water Research is pleased to host the 40<sup>th</sup> Task Force Meeting of the ICP Modelling and Mapping and 31<sup>st</sup> CCE workshop, from 23<sup>rd</sup> to the 25<sup>th</sup> April in Oslo. The meeting is kindly supported by the Norwegian Ministry of Climate and Environment and the Norwegian Environment Agency.

### Registration

Please fill out the registration form sent by CCE (CCE@uba.de) as soon as possible and no later than the 1st March.

### Social event

We plan for a small excursion and a joint dinner on Wednesday afternoon/evening and hope that everyone will join this. More information will follow closer to the meeting.

#### Practical information

If you have any questions regarding practicalities of the meeting, please contact Kari Austnes (<a href="mailto:kari.austnes@niva.no">kari.austnes@niva.no</a>) or Cathrine Brecke Gundersen (<a href="mailto:Cathrine.Brecke.Gundersen@niva.no">Cathrine.Brecke.Gundersen@niva.no</a>).

#### Venue

The event will be held at the Norwegian Environment Agency's' office. Click on this link to see it in Google Maps: <a href="https://maps.app.goo.gl/qvhAgVTTLZ3Pj9ke9">https://maps.app.goo.gl/qvhAgVTTLZ3Pj9ke9</a>





## How to get there

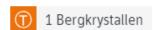
The Norwegian Environmental Agency's offices are located east of the city centre of Oslo. It is accessible both by bus and by metro (T-bane).

# From the airport

There is a direct connection from the airport to the nearest bus stop. Take bus **FB5A** from platform 12 to "Fyrstikktorget". You can find timetables and tickets here: <a href="https://www.flybussen.no/en">https://www.flybussen.no/en</a>

If your time of arrival does not match the timetable of the bus you can go by train to the city centre (station: "Oslo S") and from there to the venue by metro (se next section for info). This would also be the option if you are going from the airport to a city centre hotel. There are two different alternative train companies from the airport:

- 1. The express train with more frequent departures, "Flytoget": https://flytoget.no/en/
- 2. The regular train with less frequent departures "Vy": <a href="https://www.vy.no/en">https://www.vy.no/en</a> (this is the cheapest option, and you can buy tickets from Ruter (see below) that gives free transfer to city public transport. You need to buy a 4 zone ticket)





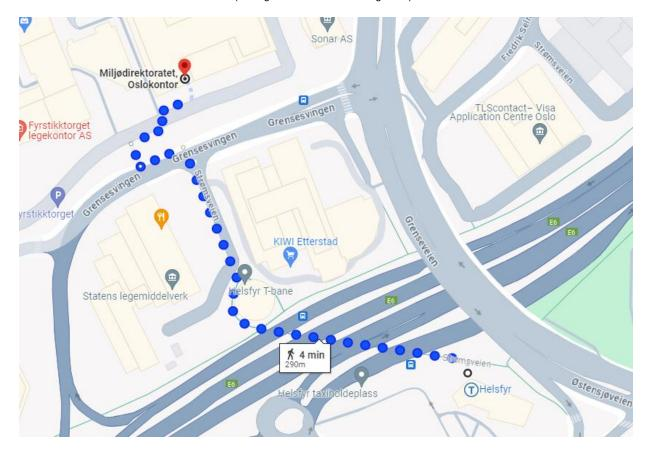




4 Bergkrystallen

Eastbound lines 1, 2, 3 and 4 all take you to the stop "Helsfyr" from Jernbanetorget (main public transport station, next to Oslo S). You can find further travel information here: <a href="https://ruter.no/">https://ruter.no/</a>. The easiest way to buy tickets and find your way around is by using the Ruter app. A 1 zone ticket is sufficient for all travels within Oslo.

The venue is a 4-minute walk from the metro (the big road is crossed underground):



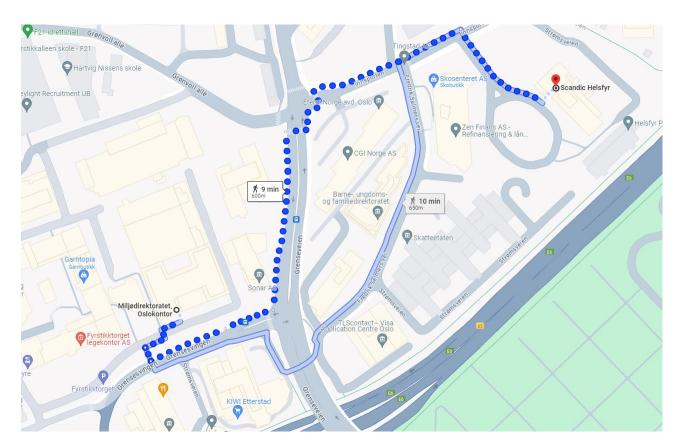
#### Recommended accommodation

### Scandic Helsfyr

Innspurten 7

0663 Oslo

This hotel is located a short 9-minute walk from the venue. All our participants have a discount code "PROMO20B". Please book your stay here: https://www.scandichotels.com/hotelreservation/



#### Other hotels

# Clarion Hotel, The Hub

Biskop Gunnerus gate 3, 0155 Oslo

Located right next to the main public transport central "Jernbanetorget"

# **Comfort Hotel, Grand Central**

Jernbanetorget 1, 0154 Oslo

This hotel is in the original Central Train Station building in Oslo.

### CityBox Oslo

Prinsens Gate 6, 0152 Oslo

A budget friendly hotel in the centre of Oslo.

