

Secretariat of the PanEuropean Transport Corridor III Dr. Brigitte Wunderlich Secretary

Current information on the PETC III

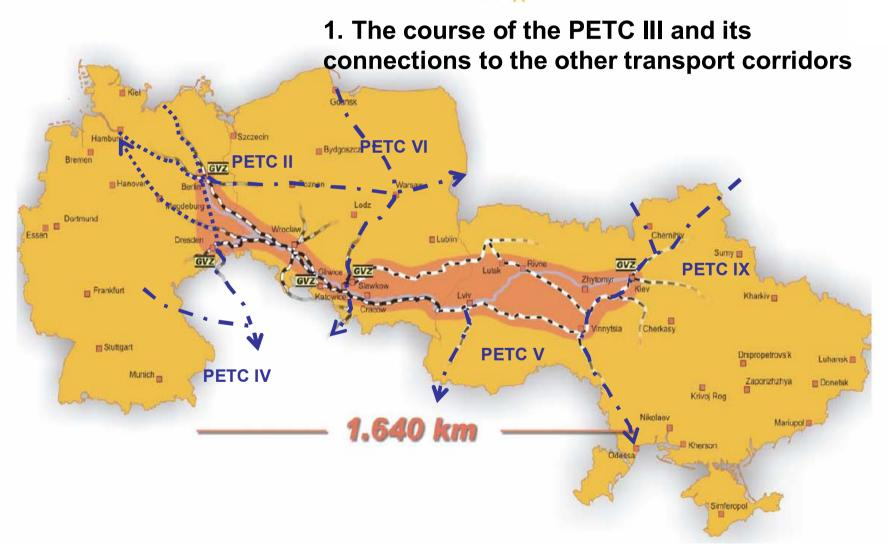
UNECE Working Party on Intermodal Transport and Logistics Geneva (March 19th and 20th 2009)



Outline

- 1. The course of the PETC III and its connections to other transport corridors
 - a short report about the results of the 9th Steering Committee meeting in Przemyśl
- 2. The PETC III and its integration into the international transport corridors and axes
 - a report on current affairs
- 3. Infrastructure situation on the PETC III
- 4. Some details of the work programme of the Secretariat for the PETC IIII for the year 2009
- 5. Expert Meeting "Railfreight in the Pan-European Transport Corridor III" on February 24th 2009 in Dresden







Some important decisions of the 9th Steering Committee meeting (November 2008 in Przemyśl)

- 1. The members of the Steering Committee decided to support the implementation of the Pilot Freight Train for PETC III
- 2. The members of the Steering Committee welcomed the secure parking facilities with IT-based access control at the border crossing points PL/UA
- 3. The members of the Steering Committee support all efforts for the improvement of interoperability in the rail routes of the corridor



2. The PETC III and its integration into the international transport corridors and axes – a report on current affairs

The European Commission published in 2007 the Communication

"Guidelines for transport in Europe and neighbouring regions"


"Extension of the major trans-European transport axes to the neighbouring countries"

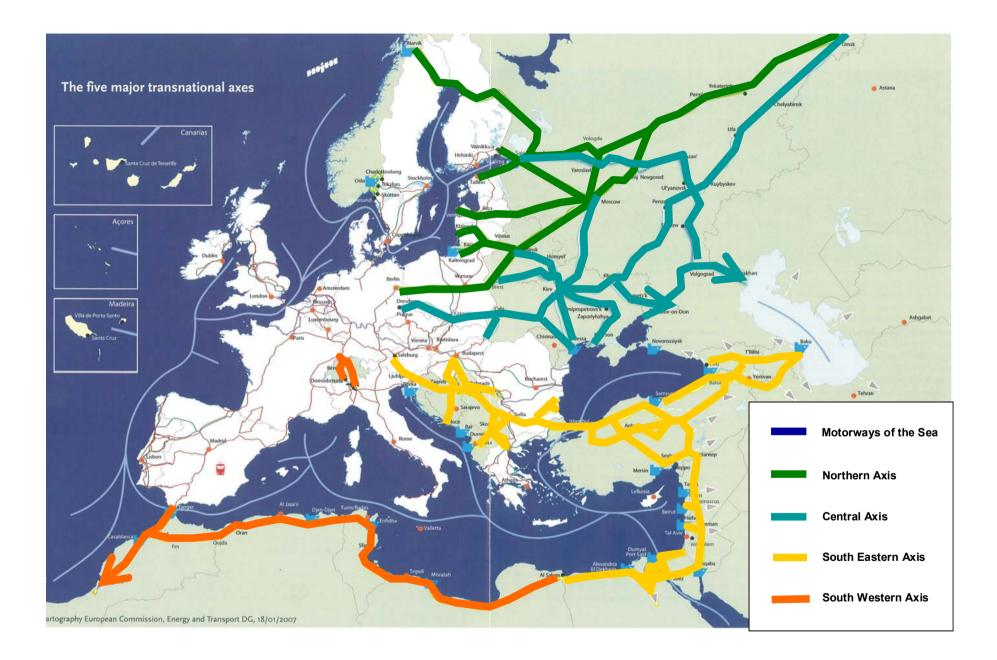






The commission defined 5 major transnational transport axes (proposed by the High Level Group II under the direction of Ms. Loyola de Palacio).







Priorities for the DG TREN are:

- the expansion/upgrading of infrastructure in the axes

and

- the implementation of "horizontal measures".



The "horizontal measures" (examples)

- ensuring interoperable rail systems
- overcoming technical obstacles to interoperable rail systems
- legal interoperability between the EU/COTIF zone and the OSJD zone
- interoperable telecommunication and data exchange systems
- elimination of organisational hindrances (customs, acceptance of technical checkups, promotion of a "one-stop office" by neighbouring customs offices)

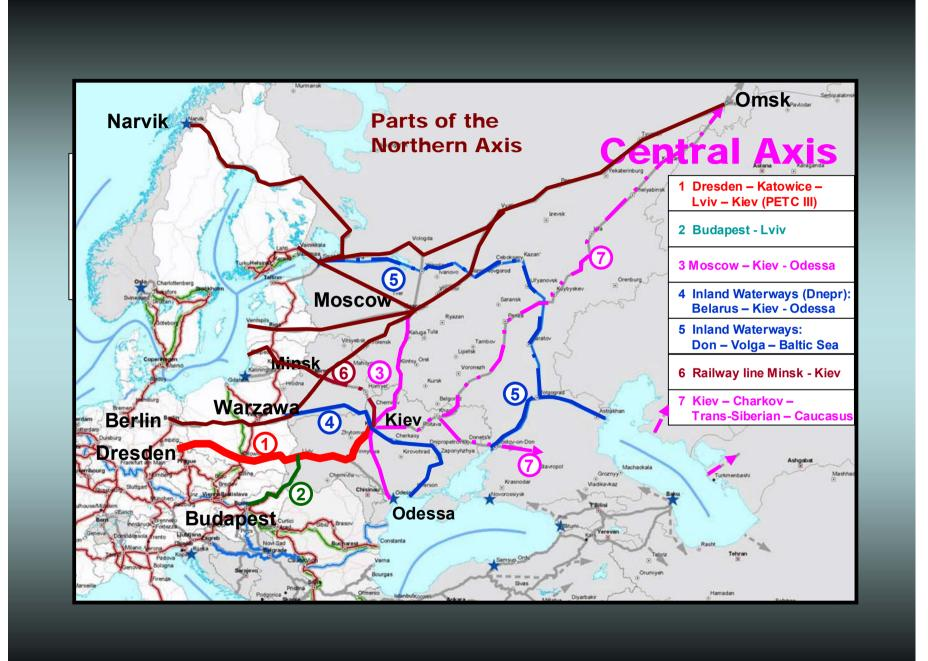


- optimal design of border crossing points
- satellite navigation systems
- solution of visa questions
- efficient security and border controls, elimination of legal uncertainty
- fight against all sorts of smuggling , illegal migrants, weapons and drugs
- etc.



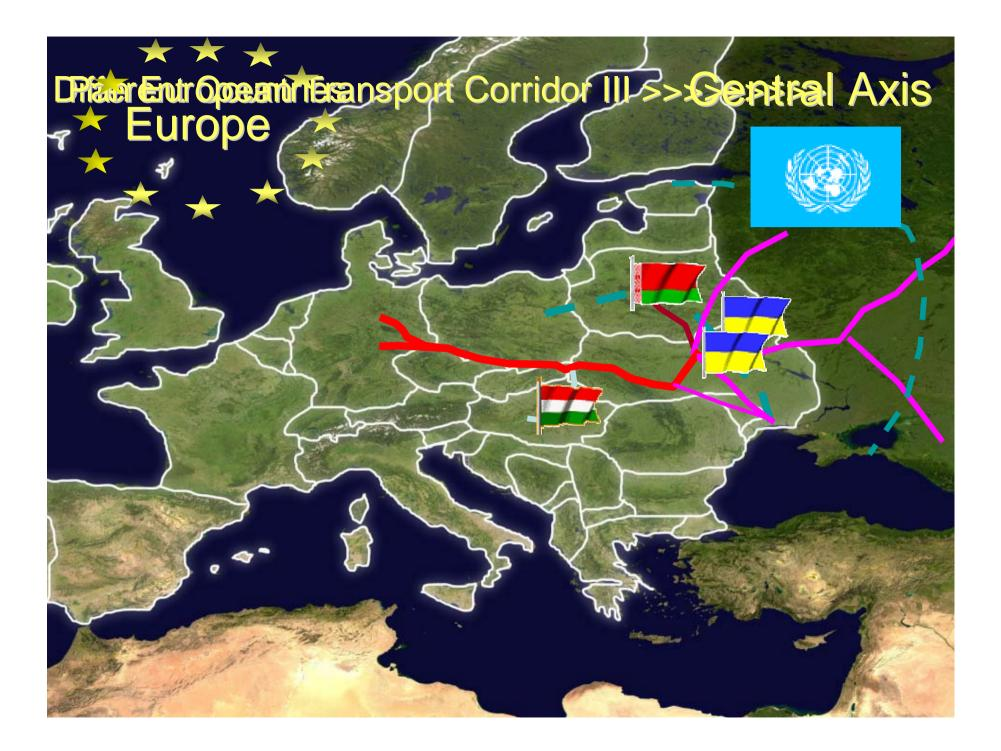
The PETC III is fully integrated into the Central Axis and consequently, a substantial part of this axis







- The routes of the Central Axis named in the HLG report include approximately
 9,000 km track lines
 9,000 km roadways
 5,000 km inland waterways
- and the following participating countries: Belarus
 Germany
 Hungary
 Poland
 Russia
 Ukraine







What is the current state in Brussels to manage the Central Axis?

- It exists a working group for the Central Axis, in this group all countries are represented which belong to the Central Axis and other interested countries.
- The EU COM appreciates the activities of the member countries of the PETC III (D / PL / UA) and the Secretariat of PETC III very high.
- The EU COM provides the Secretariat of the PETC III as "Nucleos for the Secretariat for the entire Central Axis".



The inclusion of the countries

- Slovakia
- Moldova
- possibly Romania

in the Central Axis is in discussion!



- The Secretariat of the PETC III is integrated in the drafting of the future strategy for the management of the axis.
- The management of the Central Axis shall start in 2011.
- The working group will deliver its report by autumn 2009.



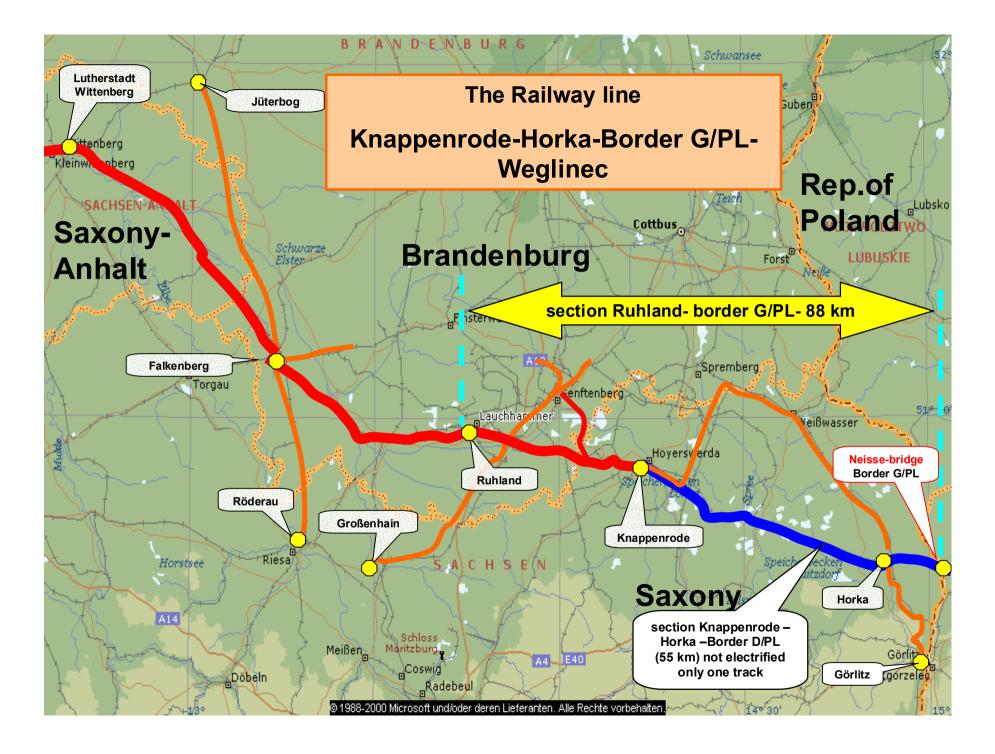
Important issues to be decided

- What are the rules for cooperation between the countries in future (MoU or Treaty)?
- What is the best way to create the management for the Central Axis in the future?
- The financing of the management is a completely open question up to now.



3. Infrastructure situation on the PETC III

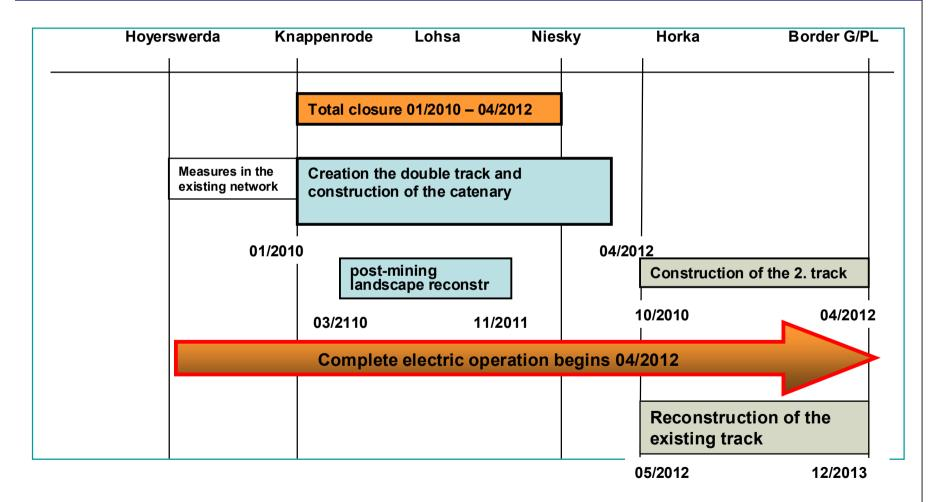
The railfreight route Knappenrode – Horka – border G/PL – (Weglinec)



Upgrading and electrification Knappenrode-Horka-border G/PL



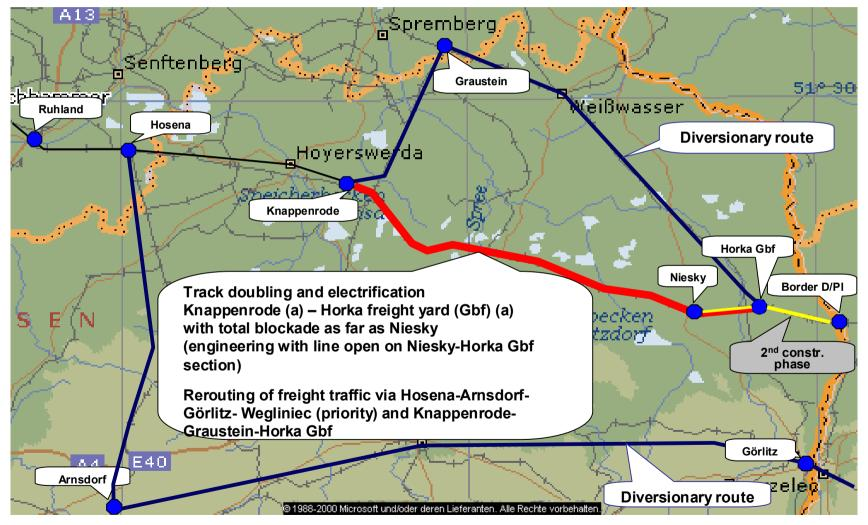
Construction sequence and definition of the total closure of sections in the period 01/2010 – 04/2012



Line Upgrade Knappenrode-Horka-German/Polish Border



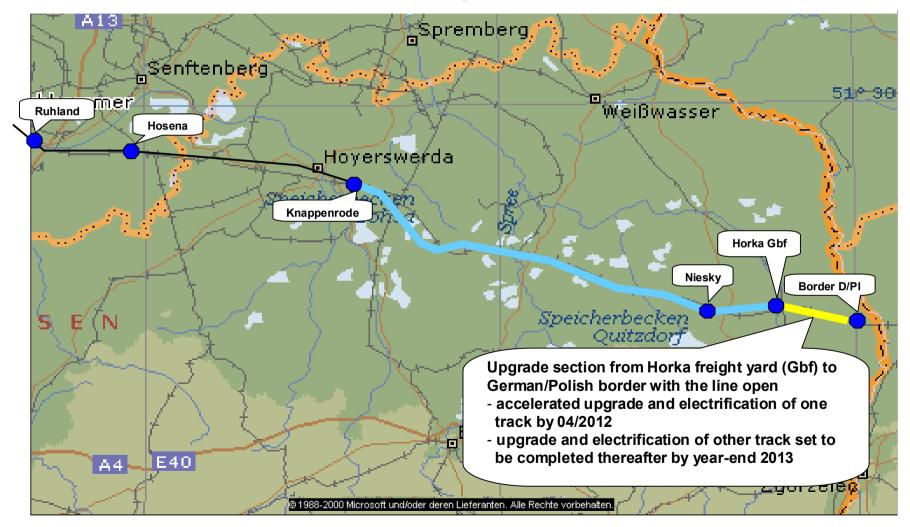
1st phase of construction 2010 to mid-2011 - Rerouting



Mobility Networks Logistics



Line Upgrade Knappenrode-Horka-German/Polish Border 2nd phase of construction year-end 2010 to 2013 Rerouting



Mobility Networks Logistics





Neisse bridge between Horka and Bielawa dolna





Development of the infrastructure in Poland (rail and road)

No 29 of 52

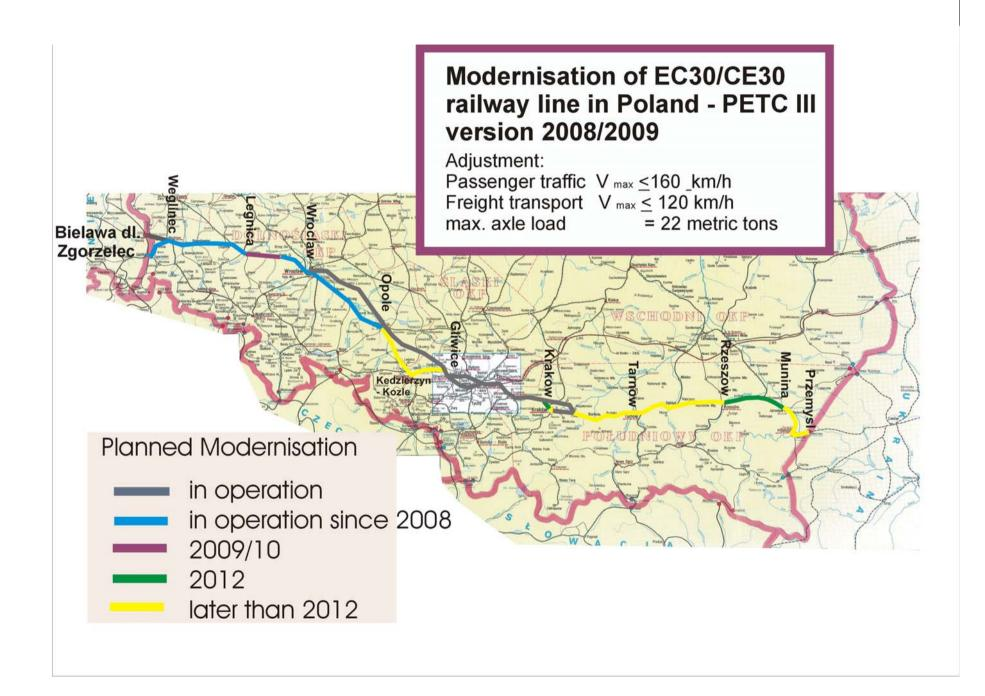
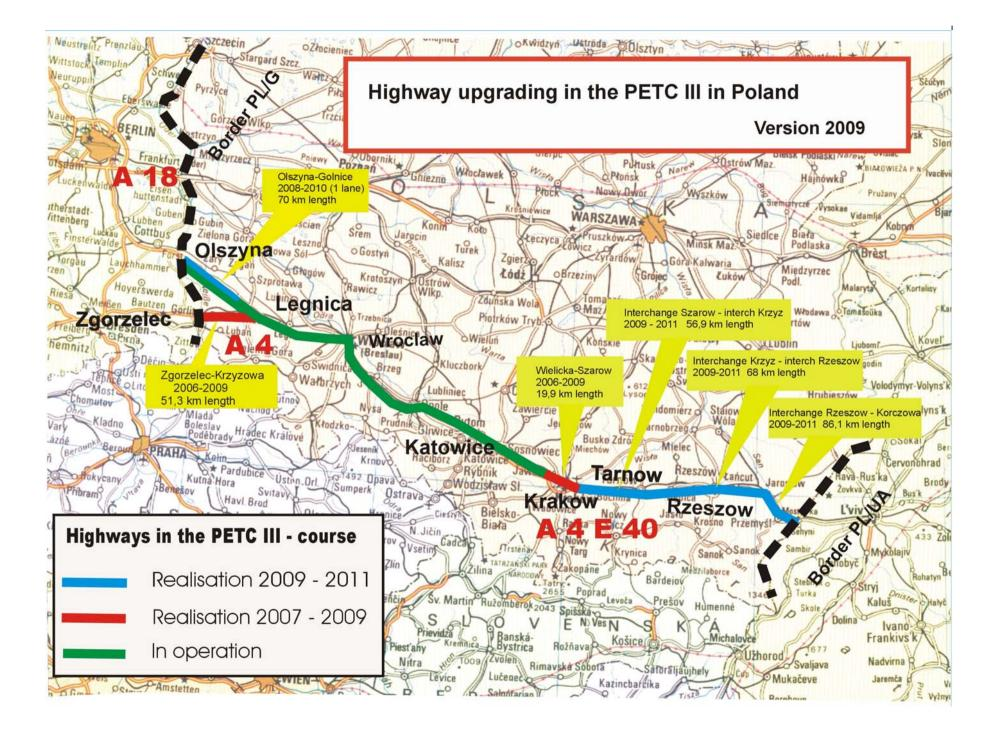


Image: Image:<	<u> </u>				0			9				ĸ		M	N	0	P							w	x	v	2		40		*	
Image: Normal base Image:	14	ilway	start node name		length (km)	type	activity			kind of traction	voltage				axie load (t)	(1) maximum maximum technical command number of length of places in speed length of standard- control possibilities tracks which the				which the trains in 24 which volumes volumes			passenger volumes	separate control:			cts and planning	~				
Image: Normal base Image:	60	npany						passenger traffic								(km/h)	trains (m)	target		for over- taking	where overtaking	maximum gradient of	does not	both	insufficient length of	(militiyear)	personalyea					remerka
																					is possible (m)	12,5 % is esceeded	standard	directions	linits		n					
	1					convertional																			trains							\vdash
Image Image <th< td=""><td>2 Gerr</td><td>way DB P</td><td>Hoyenseerda</td><td>Knappenrode HorksBorder</td><td></td><td>line conventional</td><td></td><td>_</td><td>_</td><td></td><td>15 EV AC</td><td>2</td><td></td><td></td><td></td><td></td><td></td><td></td><td></td><td></td><td></td><td></td><td colspan="4"></td><td></td><td></td><td></td><td>presently in planning stage, construction</td><td>aim of the project is electrification and of the 2. track til 2013</td><td></td></th<>	2 Gerr	way DB P	Hoyenseerda	Knappenrode HorksBorder		line conventional		_	_		15 EV AC	2																		presently in planning stage, construction	aim of the project is electrification and of the 2. track til 2013	
1 Name Name <t< td=""><td>3</td><td></td><td></td><td>DPL</td><td></td><td>ite.</td><td></td><td></td><td>,</td><td></td><td>-</td><td></td><td></td><td></td><td></td><td></td><td></td><td></td><td></td><td></td><td></td><td></td><td colspan="4"></td><td></td><td></td><td></td><td></td><td></td><td>1 </td></t<>	3			DPL		ite.			,		-																					1
Name Name <th< td=""><td>Gerr</td><td>way DB</td><td>Dreeden</td><td>Görlitz Border DIPL</td><td>102</td><td>ine</td><td>Ine</td><td>100,0</td><td>yes</td><td>dissel</td><td></td><td>2</td><td>1435</td><td>UIC 505-1</td><td>21</td><td>120</td><td>600</td><td>AGC/AGTC</td><td>LZB</td><td>5</td><td>600</td><td>Neustadt - DD- Kintrachel</td><td colspan="4">* no 62 no - 0,4</td><td>0,4</td><td colspan="3">joint control in running planning.</td><td>stage electrification</td><td></td></th<>	Gerr	way DB	Dreeden	Görlitz Border DIPL	102	ine	Ine	100,0	yes	dissel		2	1435	UIC 505-1	21	120	600	AGC/AGTC	LZB	5	600	Neustadt - DD- Kintrachel	* no 62 no - 0,4				0,4	joint control in running planning.			stage electrification	
Name Name <th< td=""><td>5</td><td>-</td><td></td><td></td><td></td><td></td><td></td><td></td><td><u> </u></td><td></td><td></td><td></td><td></td><td></td><td></td><td></td><td></td><td></td><td></td><td></td><td></td><td></td><td>6</td><td></td><td></td><td></td><td></td><td></td><td></td><td></td><td></td><td></td></th<>	5	-							<u> </u>														6									
Image Image <th< td=""><td></td><td></td><td>Zgorzelec Border D/PL</td><td>Wegliniec</td><td>27</td><td></td><td>passenger Ine</td><td>100</td><td>yes</td><td>dissel</td><td></td><td>2</td><td>1435</td><td>GD+</td><td>22</td><td>120</td><td>600</td><td>AGO</td><td>MANUAL</td><td></td><td>637</td><td>10</td><td></td><td>90</td><td>y and</td><td></td><td>0,509</td><td>joint control</td><td>in motion</td><td></td><td></td><td>joint control for</td></th<>			Zgorzelec Border D/PL	Wegliniec	27		passenger Ine	100	yes	dissel		2	1435	GD+	22	120	600	AGO	MANUAL		637	10		90	y and		0,509	joint control	in motion			joint control for
Northolds North	6																			3		<u> </u>							ine on the sections Weglinico-Zg	orpelec and Wegliniec-Bielawa Doina	realized now	
1 Name number number <t< td=""><td>Pole</td><td>nd PKP</td><td>Beizva Doctor D/D</td><td>Weginiec</td><td>13</td><td>convertional</td><td>treight line</td><td>0</td><td>yes</td><td>electified</td><td>SKV DO</td><td>2</td><td>1435</td><td>GD+</td><td>22</td><td>80</td><td>600</td><td>AGTO</td><td>MANUAL</td><td></td><td>762</td><td>no</td><td></td><td>90</td><td>Carbidow</td><td>5,557</td><td></td><td>separate</td><td>in motion</td><td>located in Poland", ISPA / Cohesi</td><td>ion Found / state budget - (2004 - 2008)</td><td>to passenger</td></t<>	Pole	nd PKP	Beizva Doctor D/D	Weginiec	13	convertional	treight line	0	yes	electified	SKV DO	2	1435	GD+	22	80	600	AGTO	MANUAL		762	no		90	Carbidow	5,557		separate	in motion	located in Poland", ISPA / Cohesi	ion Found / state budget - (2004 - 2008)	to passenger
No. No. No. O No. No. </td <td>7</td> <td>**</td> <td>BOIDHY DIPL</td> <td></td> <td>, in the second se</td> <td></td> <td></td> <td colspan="3">And And And And And And And And And And</td> <td></td> <td></td> <td></td> <td></td> <td></td> <td></td>	7	**	BOIDHY DIPL																	, in the second se			And									
1 1	Pole	nd PKP	Mandalan	Millionatore		convertional	minut institu			ala shifted	200100		1478	-	~				1				88.	200 400 XX 7716			1.210					
1 0	٥	9.A	regime	Maconton		line	Fixed Dark	30,1	yes	electries	avoc	·	14.0	Callet		120	000	~	AUTOMATIC E 650 to								1,210					
1 0														-	oto	to	1							and node				avla load (+)			movimu	
a) b) b)<	Pole	nd PKP S.A	Mikowice	Wrodaw Muchobor	89	conventional line	mixed traffic	30,2	yes	electified	SKV DC	2	1435		Sla	ue	er j start node						end node				axie ioau (l)			maximu	IIII	
a) b) b)<	9			Western										railway					name				name							sneed	ł	
Image: Section of the secting of the secting of th	10 Pola	nd PKP S.A	Woclaw Muchober	Brochow WD-A	14	conventional line	Ine	100	yes	electified	SKV DC	2	1435	Tanway					name					name				1 1				
Image: Section of the secting of the secting of th	Pole	nd PKP S.A	Brochow		70	convertional line	mixed traffic	44,1	yes	electified	SKV DO	2	1435	company																	l (km/h)
1 1	11 Pola	nd PKP			30	convertional	mixed traffic	36,0	yes	electified	SKV DO	2	1435	-					la	Laura mara a				Krakew								<u> </u>
i i	13 Pole	nd PKP 9.A	Kedzlerzyn Kozle		э	convertional line	mixed traffic	00,4	yes	electified	3KV DC	2	1435	Poland PKP					Ja	woi	ZII	ן ט	Krakow					- 6	22		100	
Image: Note of the second se				Brochow	15		treight line	0	yes	electified	SKVDC	2	1435	SΔ					Szc	ral		ıa I	Mydlniki						2	.2	100	
at bit bi	Pole	nd PKP		Opole		convertional	twint in			alactificat	389.00	,	1495									<i>i</i> a					\rightarrow	-				_
 	10 Pole	nd PKP												Poland PKP					K	rak	ow			Kr	ako	W	I				100	
a wind wind a wind wind a wind	Pole	nd PKP	Groszowice Gilwice	Katowice		line conventional			-										Mudlpiki				Clowny				22		22	120		
Image: Normal bases	Pole	nd PKP		Myslowice		conventional								S.A					iviyainiki				Glowny									
3 3 4000 1	Pole	nd PAP	Myslowice	Jaworzno Gzozakowa	12	conventional	mixed traffic	41,2	yes	electified	SKVDC	2		Poland DKD					ĸ	rak	<u></u>											
2 1	20 Pole	nd PKP 9.4	Jaworzno Szczakowa	Krakow Mydiniki	a	conventional line		\$3,5	yes	electrified	SKVDC	2	1435	De l'arrounder de regelance d'arround				<u> </u>					Podleze					2	2	120		
2 / 1 / 1 / 1 / 1 / 1 / 1 / 1 / 1 / 1 /	21 21	nd PKP S.A	Krakow Mydiniki			conventional line	passanger Ine					-		S.A					Glowny				I GUIDEO							120		
1/2 Notes 1/2 Notes 1/2 Notes 1/2 Notes 1/2	22	S.A				ine .												. -														
1/2 1	23 Pole	S.A nd PKP	Mydinki			line convertional						2			blan	Id F	۲KF	΄Ι					Podleze						2	22	100	
is Description Description <thdescription< th=""> <thdescription< th=""> <thde< td=""><td>24 Pole</td><td>S.A nd PKP</td><td>Tamów</td><td>Przeworak</td><td></td><td>conventional</td><td></td><td></td><td></td><td></td><td></td><td>2</td><td></td><td></td><td>S</td><td>Δ :</td><td></td><td></td><td></td><td></td><td>2</td><td>.2</td><td>100</td><td></td></thde<></thdescription<></thdescription<>	24 Pole	S.A nd PKP	Tamów	Przeworak		conventional						2			S	Δ :													2	.2	100	
27 6.4 7800 km 70.0 km 10 km	Pole	nd PRP 9.A	Przeworsk		50	conventional	mixed traffic	42,5	yes	electrified	SKVDC	2	1435	1. 1. 1. 1. 1. 1. 1. 1. 1. 1. 1. 1. 1. 1				_	INIYUIIIKI				↓					↓ _ ↓				
1/2 1/2 1/2 1/2 1/2 1/2 1/2 1	Pole 27	nd PKP S.A	Poenyal	Medyka Borden PL/UA	14	conventional line	mixed traffic	19,4	yes	electified	SKVDC	2	1435	Poland PKP									_									
0 Unitedited United Unit	26 	line UZ	Poenyal	Mostyska 2	20	conventional	mixed traffic	50,0	yes	electified	SKVDC	2	1520						Podleze					Tarnw					2	22	120	
$\frac{1}{2} \frac{1}{2 \operatorname{trains} \operatorname{train}} \frac{1}{2 \operatorname{trains}} \frac{1}{2 tr$	30 Ukn	ine UZ	Mostyska 2			conventional line						2		S.A																		
0 100000 100000 100000 100000 100000 100000 100000 1000000 10000000 1000000000000000000000000000000000000	31 Ukn	ine UZ	LW	Krasne		convertional line	mixed traffic		уна	electified	27,5 KV AO	2		CONTRACTOR CONTRACTOR CONTRACTOR																		
10 Userie UI Tended State 10 Userie 10 Userie 17 Userie 18 Userie 18 Userie 17 Userie 18 Userie 17 Userie 17 Userie 18	32 Ukn	ilne UZ	Kraane			conventional line			уна			2							Tarnw				Przeworsk						22		120	
julicity 1 the the <t< td=""><td>30</td><td>_</td><td>Temopol</td><td></td><td></td><td>line</td><td></td><td></td><td></td><td></td><td></td><td></td><td></td><td></td><td>S</td><td>A.</td><td></td><td></td><td colspan="4"></td><td colspan="4">11200013K</td><td></td><td></td><td colspan="2">~~</td><td>120</td><td></td></t<>	30	_	Temopol			line									S	A.							11200013K						~~		120	
No. Definition of the final content of the state into the final content of the fina	24	_	Podvolochiak Obreak: dol			line convertional						-															\rightarrow	-+				
1/2 United U Vision UZ <	36	_	Zmerinka			ine convertional						-		Poland PKP					Drzoworak					Drzomuol					22		100	
<u>se</u> <u>Univer 12 kazen Patto 10 <u>Ba</u> <u>nost mito 700 yei eentes 750 x 2 150</u> <u>se Univer 12 Patto 10 <u>Ba</u> <u>nost mito 700 yei eentes 750 x 2 150</u> <u>se Univer 12 Patto 10 <u>Ba</u> <u>nost mito 700 yei eentes 750 x 2 150</u> Poland PKP <u>Przemysl</u> Medyka 22 120</u></u></u>		_	Vinita									_			C	Δ			FIZEWOISK					Przemysi					22		120	
	30 Ukn	line UZ	Kazatin	Fastov	80	convertional	mixed traffic	70,0	уна	electrified	27,5 KV AC	2	1520															_	-			
		ilve UZ	Fastov	Kylv	57	convertional line	mixed traffic	75,0	уна	electified	27,5 KV AO	2	1520	Poland PKP									Medvka									
	41																Przemysl									22			120			
	<u> </u>													S.A							Border PL/UA											

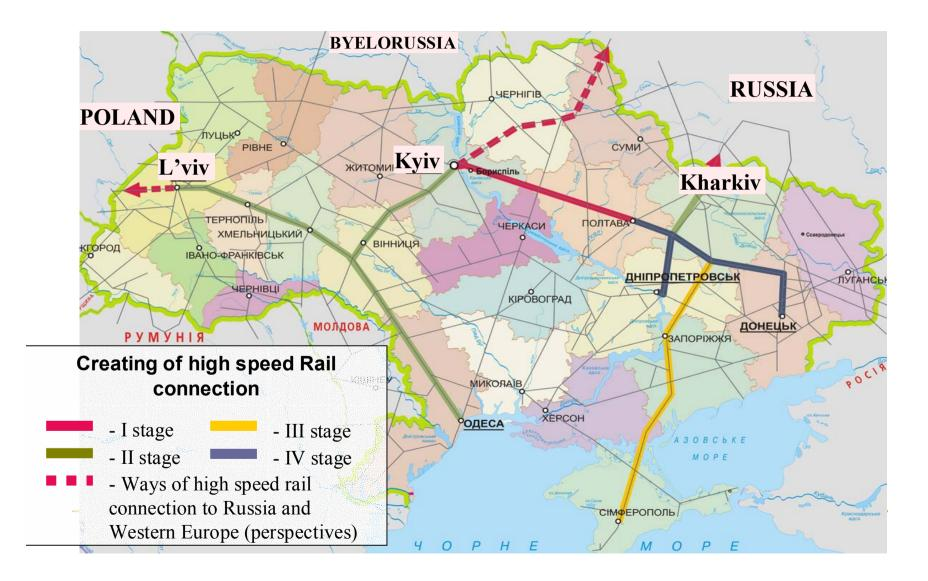




Development of the infrastructure in the Ukraine (rail and road)

No 33 of 52

RAIL HIGH SPEED CONNECTION







Project Connects Polish/EU and Ukrainian rail systems with 80 km 1435 mm track to Lviv

The city administration Lviv is planning an UIC 1435 mm rail track between Przemysl and Lviv. The route should insure a fast connection (speed \geq 200 km/h) between Poland and the Ukraine. The project includes a new railway infrastructure as well as a new passenger terminal in Lviv, depots and maintenance facilities.

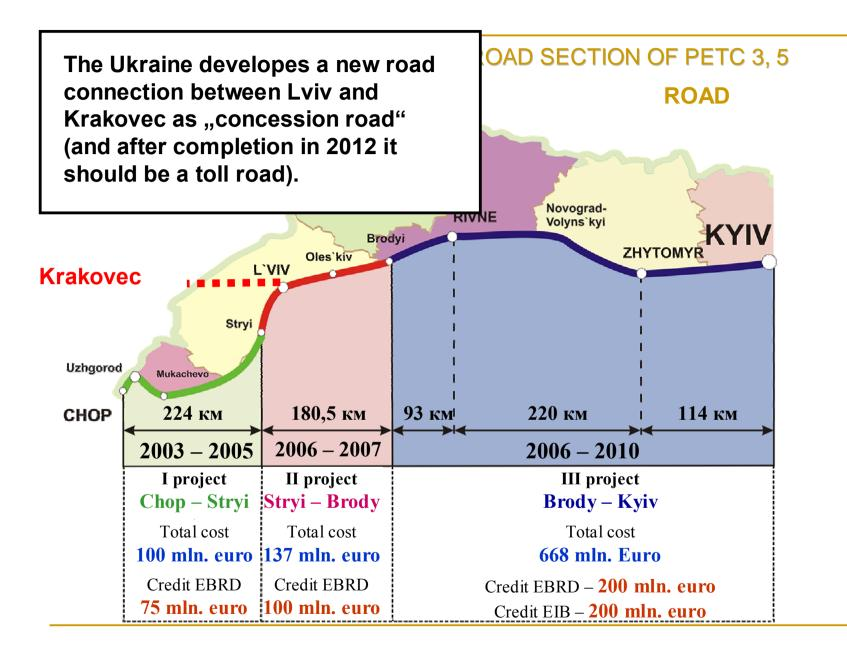




The current situation in this project is the following: The Lviv Oblast State administration, the Lviv Council and a consortium of Dutch companies prepare a feasibility study (an agreement exists). The price for the study is estimated with 350.000 € (partly financed by the Dutch and the Ukrainian partners). The economic crisis is the reason for postponing the project (possibly the project will start in 2009).

	Priority objects of Concession in the Ukraine						
Nr.	Name of the sections	category	length in km	Mill. EUR			
Objects of Concession							
1	Lviv - Krakovets	Ι	84,4	255			
2	Lviv - Brody	Ι	78,8	205			
3	Brody - Rivne	Ι	94,8	230			
4	Ukrainian Cordon Kiev to Vinnitsa	Ι	146	466			
5	Kiev – Charkow - Dovshanskij	Ι	48,7	179			
6	Ukrainian cordon incl. Kiev	I	735	4108			
	TOTAL		1188	5443			
Perspectiv objects of concession, depending on the program for road-development							
7	Big Highway cycle Kiev	Ι	206	3700			
8	Odessa - Reni	Ι	327	970			
	Novomoskovsk – Saporoshe – Melitopol – Dshankoij - Simferopol	Ι	420	1544			
	Ukrainian part of the transport corridor on the course Lviv - Ternopil-Vinnitsa -Uman-Dnepropetrovsk	I, II	893	3759			
	TOTAL		1846	9973			







- 4. Some details of the work programme of the Secretariat for the PETC III for the year 2009:
- main objective is the cooperation with the DG TREN in the drawing up of an administrative model for the Central Axis

furthermore

- data-collecting on the progress of upgrading measures for the corridor infrastructure
- implementation of the decisions adopted by the 9th meeting of the Steering Committee and preparation of the 10th meeting
- implementation of a pilot train in the PETC III
- market analysis for freight transport in the Corridor



- intensification of activities of "Freight Transport" working group
- support of construction measures on the railway freight transport route German/Polish border via Horka to Knappenrode
- updating the presentation/exhibition, which provides information on the PETC III
- improvement of clearance procedures at the border-crossing points







5. Expert Meeting "Railfreight in the Pan-European Transport Corridor III"

The meeting took place on February 24th 2009 in Dresden. 41 participants (Polish and German Transport Ministries, Saxon Ministry for Economic Affairs and Labour, Polish and German railway companies, the Ukrainian embassy in Germany, freight forwarders, representatives of the chemical industry and private operators of railway routes and hubs) discussed the situation and the future of goods transport in the corridor. The possibilities for improvement the performance of the PETC III for rail freight transportation were priorities in the meeting.







The meeting was chaired by Mr. Olaf Krüger (Chairman of the Association of German Rail Forwarders)

The current situation is characterized by

- Falling commodity prises
- Stagnation the GUS-economy
- Lag of investment measures and lending Another problem is the competitiveness between road and rail transport especially during the economic crisis



Development of freight rates in rail/road-transport

Berlin – Kiew	2007	2008	Februar 2009		
Truck (€)	2.200	2.800	1.800 (- 35 %)		
Railway transport					
DB	+ 4 %	+ 3 %	+ 3 % (sometimes negotiable)		
PKP	+ 25 %	+ 10 %	+ 10 – 40 %		
UZ	+ 90 %	+ 40 %	? still unknown		

Geschäftsbedingungen im GUS-Bahnverkehr / 24.02.2009

Source: Mr. Olaf Krüger



Foundations for a successful railway goods transport are

- Uniform competitive Pricing in the involved railway companies
- Upgrading the infrastructure of the PETC III
- Reducing the prices for the rail using in Poland
- Modernisation the broad gauge-wagon park.



As result of the meeting were set priorities for the future work:

- border-handling processes in the PETC III
- elimination the limitation of axle load on the railway lines (<22 t) in the PETC III
- completion of the works (upgrading and electrification) in the railway line Knappenrode Horka German/Polish border
- development of phytosanitary control facilities in Medyka
- etc.



The highlight of the meeting has been the procedure:

"Signing of the cooperation agreement between ITL Railway company and the container transport centre LISKI in the Ukraine".

This agreement governs

- shipping contract
- provision waggon
- container leasing
- etc.





